## **New CSC Projects**

**Background and Update** 

Bridge bond approved by voters on March 9th to include barriered 12 foot multi use paths on both bridge replacements



#### **Connect Freeport Vision**

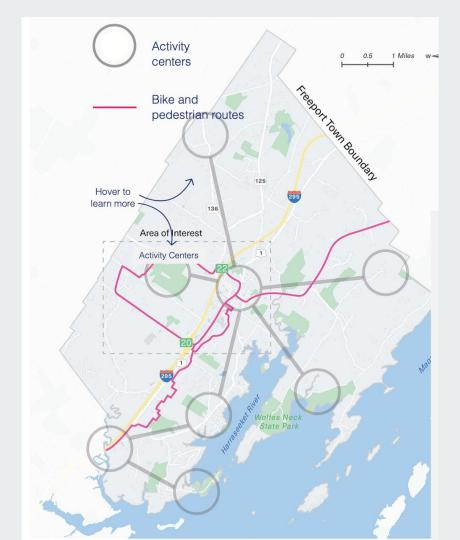
A series of trails, sidewalks, paths and shoulders that allow safe bicycle and pedestrian access to Freeport's vast array of recreational opportunities.

This vision is laid out in a 42 page plan that was developed back in 2014 called the Freeport Active Living plan

# Freeport Active Living Plan Identifies eight activity centers in

the Freeport area

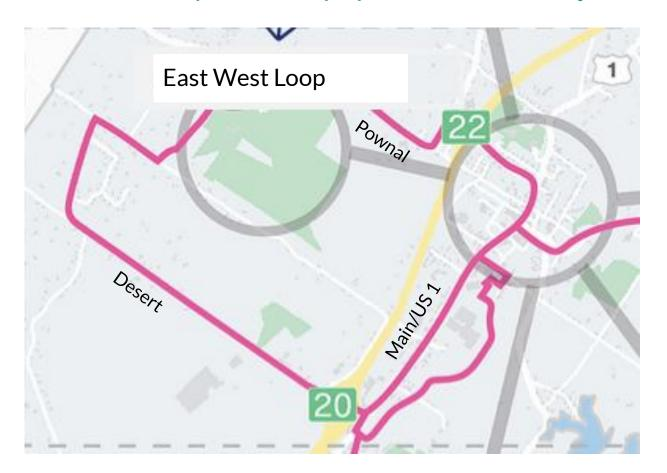
The Connect Freeport vision: Make town activity centers accessible with bike-pedestrian infrastructure.



#### **Activity Centers**

- 1. Downtown Freeport
- Hedgehog Mountain/Pownal and Hunter Road Recreational Fields
- 3. North Freeport Recreational Area
- 4. East Freeport Trails
- Wolfe's Neck Farm and State Park
- 6. South Freeport Village
- Casco Bay YMCA/Cousin River Trail
- 8. Winslow Park

#### The East - West Loop will connect people to bulleted community assets



- Desert of Maine
- Maine Coast School
- Freeport Middle and High Schools
- LL Bean Distribution
   Center
- Supermarkets
- Hedgehog Mountain Trails
- Pownal Rd. and Hunter Rd. athletic fields
- Town of Freeport
   Recycling Center/Transfer
   Station
- Restaurants / Breweries
- Pine St. Trail Connection
- East Coast Greenway
   Connection
- Retail District

#### **Projects Approved by CSC on March 10th:**

- Proposed: Develop multi-use path solution for <u>Yarmouth to Downtown</u>
- Proposed: Develop multi-use path solution for <u>Desert Road bridge to</u>
   <u>LLBean Distribution Center</u>
- Proposed: Develop multi-use path solution for <u>Mallett Drive bridge to</u> <u>US-1</u>
- Proposed: Develop multi-use path solution for <u>Mallett Drive bridge to</u>
   <u>Pine Tree Academy</u>



### Scope

For all projects, the following will be addressed:

- → Paths
- → Shoulders
- → Transitions
- → Crosswalks
- → Curb Cuts
- → Other

## **Next Steps!**

## Connect Freeport Workgroup

- Will merge with ALC over the next three months until ALC sunsets
- Will use Scribblemaps to document and communicate solutions for assigned projects



Connection to

Desert of Maine

**TBD** 

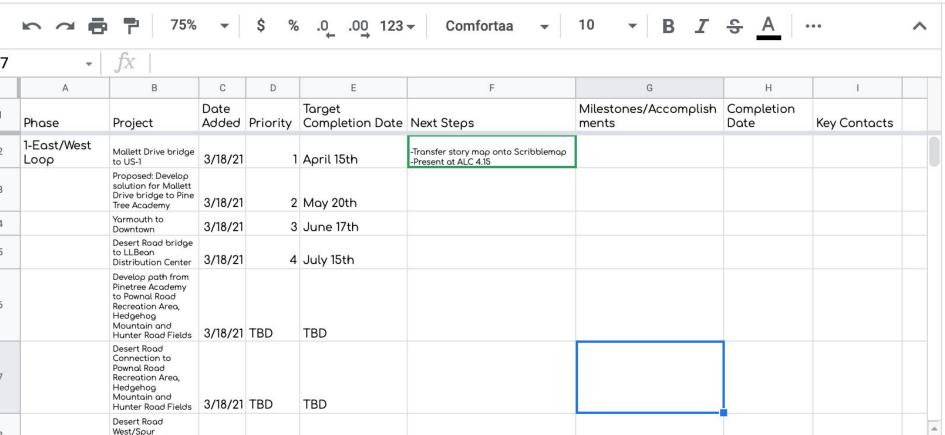
3/18/21 TBD

Connect Freeport Workgroup Project Plan 4.15.21 ☆ → ⊙

File Edit View Insert Format Data Tools Add-ons Help Last edit was 2 mi...









#### Connect Freeport Workgroup Project Plan 4.15.21 🌣 🗈 📀









File Edit View Insert Format Data Tools Add-ons Help Last edit was made 2 hour...

► ~ = 75% - \$ % .0 .00 123 - Comfortaa - 7 - B I S A ...

		В				-	0	11	1
1	A	В	Date	D	Torget Contains Date	F No. 4 Change	G Milestones/Accomplish	Completion	KC
	Phase	Project	Added	Priority	Completion Date	Next Steps	ments	Date	Key Contacts
		Desert Road Corridor-From Distribution Center to intersection with Merrill Road	3/18/21	TBD	TBD				
)		Downtown Village	3/18/21	TBD	TBD				
1	2-East Coast Greenway (ECG)	Cousins River Bridge				-MDOT pushing construction out to 2022Adam looking for more specific details from MDOTFrom CRB to the Y: MUP from bridgeAdam has been meeting with MDOT about this, specifically the design of the barrier. MDOT likes curbing. Adam will consult with CSC and ALC on design inputDovethink about consistent point of view, what we believe a safe complete streets experience will be.			
2		Cousins River Bridge to Y							
3		Y to Downtown (Show spur to Winslow Park)				Eric to carefully monitor Concord Gully Brook TIF Development Funds and how they can be used for high priority CSC projects, whether road, trail, crosswalks, etc	LL Bean to develop Concord Gully Brook trail walk		
4		Downtown to Brunswick							
5	3-Downtown to Wolfesneck								
,	4-Downtown to South Freeport								

#### **Questions?**

